Robert Wilson For: Robert Wilson Owner: April 26, 2006 Date: Purpose: Boundary Line Adjustment

Certificate of Survey SE ¹/₄ Section 6 & NE ¹/₄ Section 7, T35N R27W, P.M., M. Lincoln County, Montana

\$89°57'49"E 1321.78'

actual corner location not set

due to the location of a future road

Parcel A

25.02 acres

N89°59'27"W 881.43'

Parcel C

29.82 acres

North Line

NW INE

Section 6

Section 7

LEGAL DESCRIPTION

A tract of land located in a portion of the Southeast 4 of Section 6 Township 35 North Range 27 West, Principal Meridian, Montana, Lincoln County, Montana described as

Beginning at the $\frac{1}{4}$ Corner common to Sections 6 and 7;

Thence along the West line of the Southwest $\frac{1}{4}$ of the Southeast $\frac{1}{4}$ of Section 6 N00°00'51"E 989.51 feet;

Thence S89°57'49"E 1321.78 feet to the West line of the West $\frac{1}{2}$ of the Southeast $\frac{1}{4}$ of the Southeast $\frac{1}{4}$;

Thence along said West line S00°00'27"E 494.44 feet; Thence N89⁵58'38"W 440.65 feet;

Thence S00°00'01"E 494.54 feet to the South line of the Southwest $\frac{1}{4}$ of the

Southeast $\frac{1}{4}$; Thence along said South line N89°59'27"W 881.43 feet to the Point of Beginning. Containing 25.02 acres as shown hereon.

TOGETHER WITH a private road and utility easement on Parcei B as shown hereon. **SUBJECT TO** all existing appurtenant easements.

A tract of land located in a portion of the Southeast $\frac{1}{4}$ of Section 6 and the Northeast $\frac{1}{4}$ of Section 7 all in Township 35 North Range 27 West, Principal Meridian, Montana, Lincoln County, Montana described as follows:

Beginning at the Northeast 16 Corner of Section 7;

Thence along the South and East line of the West $\frac{1}{2}$ of the Northeast $\frac{1}{4}$ of the Northeast $^{1}_{4}$ S89°59'49"E 660.46 feet and N00°18'13"E 1321.66 feet to the Northeast Corner of the West $\frac{1}{2}$ of the Northeast $\frac{1}{4}$ of the Northeast $\frac{1}{4}$;

Thence along the East, North and West lines of the West $\frac{1}{2}$ of the Southeast $\frac{1}{4}$ of the Southeast $\frac{1}{4}$ of Section 6 N00°05'55"E 1317.86 feet, N89°58'56"W 660.63 feet, N89°41'03"W 2.45 feet, S00°00'09"E 329.16 feet and S00°00'27"E 494.44

Thence N89°58'38"W 440.65 feet;

Thence S00°00'01"E 494.54 feet to the South line of the Southwest $\frac{1}{4}$ of the Southeast

Thence \$35°24'58"E 184.08 feet;

Thence S00°17'54"W 1171.61 to the South line of the Northwest $\frac{1}{4}$ of the Northeast $\frac{1}{4}$; Thence along said South line S89°58'57"E 333.34 feet to the Point of Beginning. Containing 55.37 acres of land as shown hereon.

SUBJECT TO a private road and utility easement as shown hereon. SUBJECT TO ALL existing appurtenant easements.

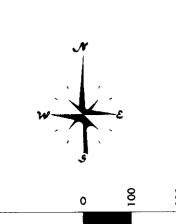
A tract of land located in a portion of the Northeast $\frac{1}{4}$ of Section 7 all in Township 35 North Range 27 West, Principal Meridian, Montana, Lincoln County, Montana described as follows:

Beginning at the $\frac{1}{4}$ Corner common to Sections 6 and 7;

Thence along the West and South lines of the Northwest $\frac{1}{4}$ of the Northeast $\frac{1}{4}$; S00°17'54"W 1321.47 feet and \$89°58'57"E 988.89 feet; Thence N00°17'54"E 1171.61 feet;

Thence N35°24'58"W 184.08 feet to the North line of the Northwest $\frac{1}{4}$ of the

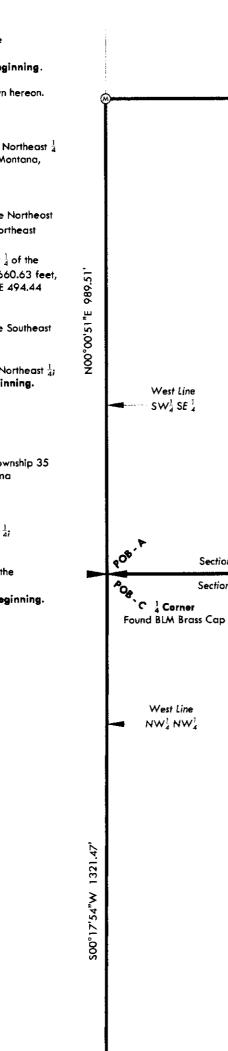
Thence along said North line N89°59'27"W 881.43 feet to the Point of Beginning. Containing 29.82 acres of land as shown hereon. SUBJECT TO ALL existing appurtenant easements.



Legend

SCALE: 1" = 200

- found monument (as noted)
- Set $\frac{5}{8}$ " x 24" rebar with a 2" aluminum cap "Belski 14731"
- Found 🚰 rebar w/ aluminum cap "Belski"
- Found 5" rebar "Marquardt 7328S"
- aliquot corner (as noted)
- quarter corner



OWNERS CERTIFICATION AND EXEMPTIONS We hereby certify that the purpose of this division is to relocate cammon boundary lines between adjoining properties outside of a platted subdivision. Therefore this division is exempt from review as a subdivision pursuant to M.C.A. 76.3.207 (1)(a).

Center-North 16

Found 3 1 USFS Aluminum Cap

We also hereby certify that Parcel A, B and C are greater than 20 acres (exclusive of roadways) and therefore are exempt from sanitation review by the Department of Environmental Quality pursuant to M.C.A.






, 2006, before me, a Notary Public for the State of Montana, personally appeared Robert Wilson known to me to be the persons whose name are subscribed on the foregoing instrument and acknowledged to me that they executed the same.




My Cammission expires 9-07-07



South line

NW4 NE 1.

S89°58'57"E 1322.22'



Northeast 16

Found USFS oluminum cap

CERTIFICATE OF COUNTY TREASURER NING LAND SURVEYOR I hereby certify, pursuant to Section 76-3-611(1)(b), MCA, that all real property taxes assessed and levied on the land described hereon are paid.

South line

W1 NE NE NE

S89°59'49"E 660.46'

East line

W2 NE 4 NE4

SE Corner of the W2 NE4 NE4

found 5" rebar "Marquardt 73285"

N89°58'56"W 660.63'

Parcel B

55.37 acres

NE Corner of the W 2 NE NE

found g rebar "Marquardt 7328S"

North line West 2

Southeast $\frac{1}{4}$ Southeast $\frac{1}{4}$

East line

 $W_{2}^{1} SE_{4}^{1} SE_{4}^{1} =$

%

Plat of Lot 2B of the t 2 Blade Trap subdi

100 j

Amended Plat of Lo

NO0°05'55"E 1317.86' L@l 2€

-N89°41'03"W 2.45'

West line W 2 SE 4 SE 4

N89°58'38"W 440.65'

385.65

old boundary — —

private road and

utility easement

State of Montana County of Montana



Certificate Of Survey No. 2564 RB

FG 06-019 Wilson

