CERTIFICATE OF SURVEY "RETRACEMENT" Gov't Lot 3, SECTION 3, T.30N., R.31W., P.M., MT.

LINCOLN COUNTY, MONTANA FOR: WILLIS

MINERAL AVENUE

AU.

BR OCH

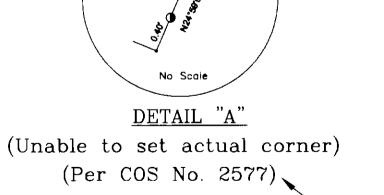
LEGEND


- FOUND 5/B INCH DIAMETER REBAR, PLASTIC CAP MARKED JRS 9958LS
- SET 5/8 INCH DIAMETER REBAR WITH PLASTIC CAP MARKED HUGHES 7322LS
- CENTERLINE RAILROAD +++-
- [] RECORD DEED, BOOK 257, PAGE 416, LINCOLN COUNTY RECORDS
- () RECORD COS NO. 2577, STAPLES 9958LS
- RECORD PLAT NO. 1, ORIGINAL LIBBY TOWNSITE 1

BURLINGTON NORTHERN . SAWTE FE RAILROAD Parcel "A" ±0.309 ACRES Encroachment Top Back Curb FIRST ST. BLOCK 3 ORIGINAL TOWNSITTE (00.00) LOF 7 Mea 30 - 120

^{LOT}22

GOV'T LOT 3





DATE: JULY 2005

PURPOSE OF SURVEY

The purpose is the survey is the retracement of a recorded deed, Book 257, Page 416, and re-establish obliterated/lost corners and mark property boundaries. Therefore no division of land is hereby created and is exempt from review as a subdivision, 76-3-404, MCA.

METHOD OF SURVEY

A total station with data collector with closed traverse procedures was used to tie previously set controlling monuments by Pete Landis, June 2005.

BASIS OF BEARING

The basis of bearing for this survey is N24'59'E, as shown on Original Libby Townsite Plat No. 1 and Certificate of Survey No. 2577, between 5/8 inch diameter rebars marked 9958LS, being the southeasterly lot line of Block 3, Lot 22.

HISTORY OF SURVEY

Alvoh F. Hughes,

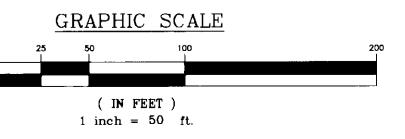
- 1892 Plat No. 1, Original Libby Townsite, D. Mumbrue
- 1977 COS No. 292, Block 3, Lots 1 and 2, J. W. Ninneman, 534ES
- 1997 COS No. 2577, Block 3, Lots 14 22, J. R. Staples, 9958LS
- 1999 Quitclaim Deed, Lincoln County Records, Book 257, Page 416

LAND SURVEYOR'S CERTIFICATION

I hereby certify that I am a Registered Land Surveyor in the State Thereby certify that I am a Registered Land Surveyor in the State errobitar that the survey shown on this Certificate of Survey has been prepared under my supervision and in accordonce with the Montana Code Annotated, Sections 76-3-101 through 76-3-625, and the Lincoln County Regulations adopted pursuant thereto. Winds7.

EXAMINING LAND SURVEYOR'S CERTIFICATION Approved this 26th day of ____ AUGUNT ER Examining Land Survey O SURV

CLERK AND RECORDER'S CERTIFICATION State of Montana, County of Lincoln, filed this _____dav August Carol A. Co



CERTIFICATE OF SURVEY NO. 3451 Da 187575